

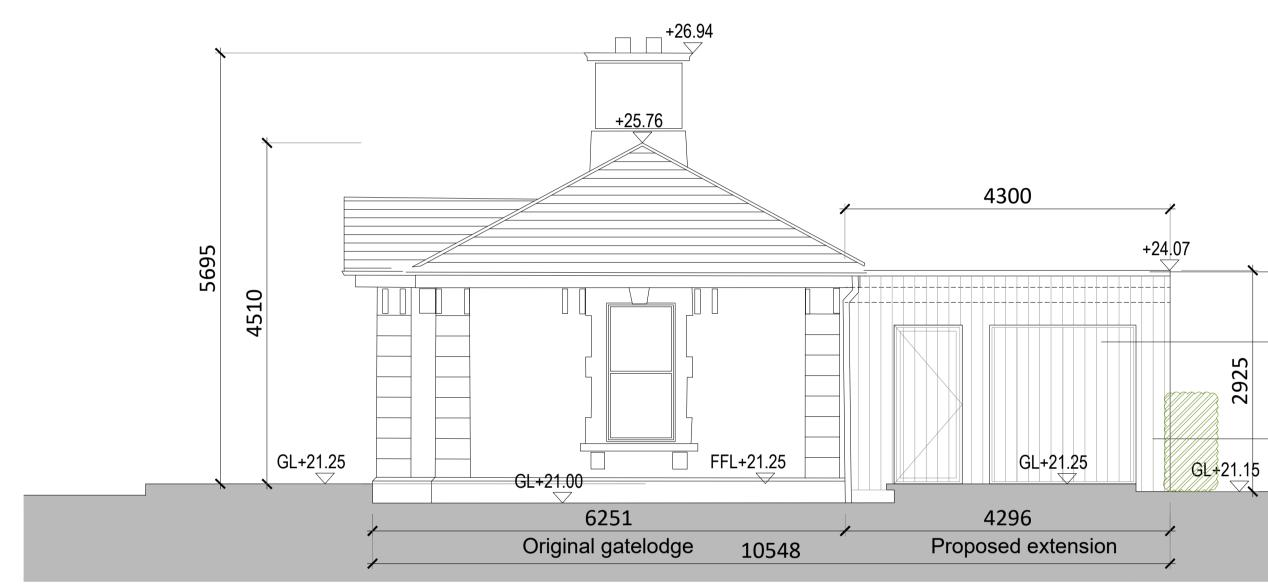
Pressed metal capping

Burnt larch cladding

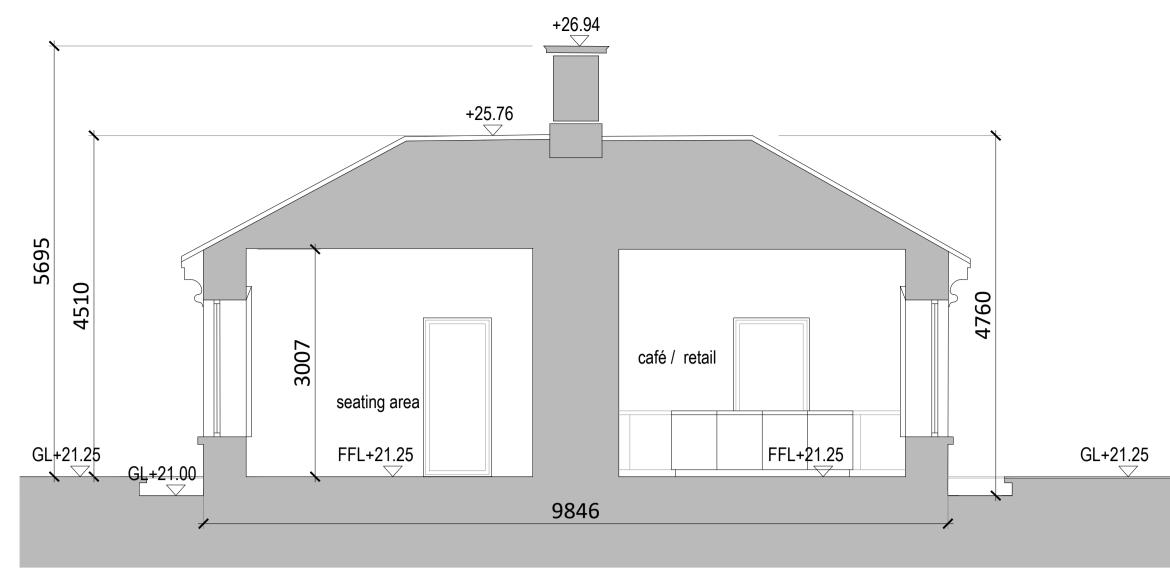
New doors

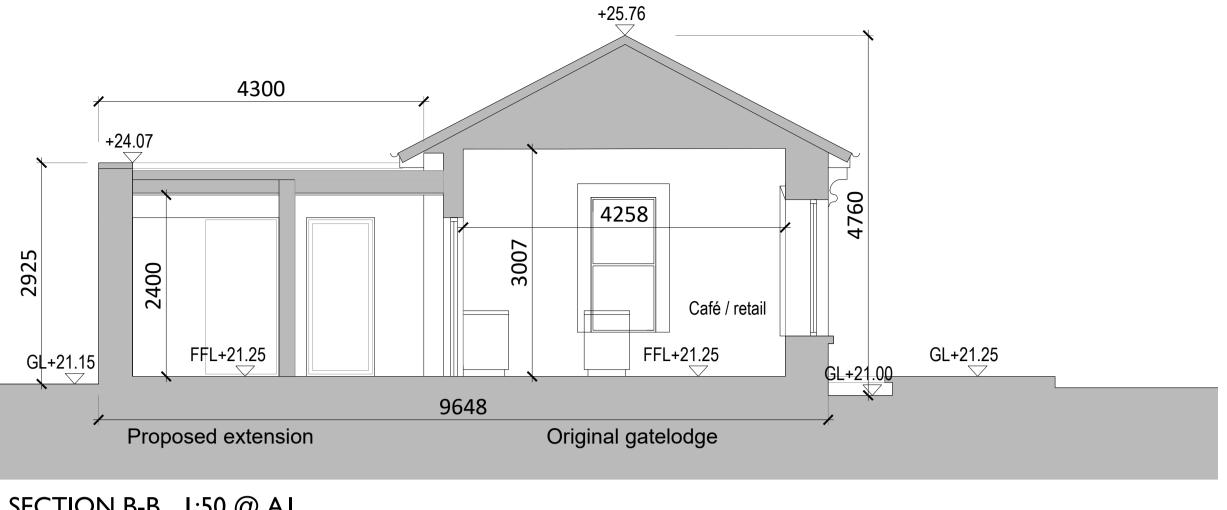
2925

SOUTH WEST ELEVATION 1:50 @ AI





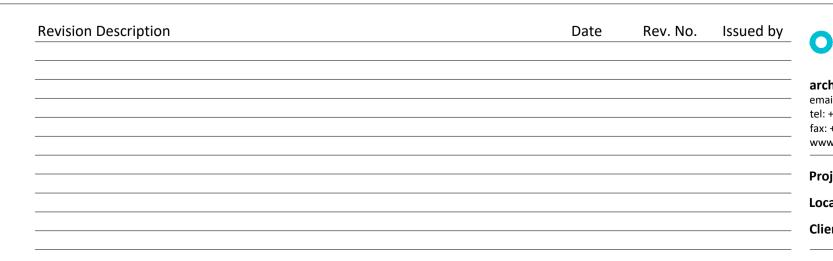




SECTION B-B 1:50 @ AI



## NORTH WEST ELEVATION 1:50 @ AI





Figured dimensions only to be used. This drawing is copyright of O'Mahony Pike Architects Ltd. All information is shared as per approved use in accordance with BS1192(2007) + A2(2016), Table 5; Standard Codes for Suitability of Models and Documents. If 'Information Approval Check' is empty, this information has been shared at S0 - WIP.

o mahony pike				Project No.: Project Lead:	1706A DM	Scale @ A1: 1:50 Date Printed: 17.12.2021
architecture   urban design email: info@omahonypike.com tel: +353 1 202 7400		<b>Dublin</b> The Chapel Mount St. Anne's	<b>Cork</b> 26 South Mall Cork City	Drawn By:	JMP	Current Rev.:
				Model No.:	1706A-OMP-PS02-ZZ-DR-A-1100	
fax: +353 1 283 0822 www.omahonypike.com		Milltown, Dublin 6 D06 XN52 Ireland	Co. Cork T12 R2RV Ireland	Purpose:	Planning	
Project:	Propos	ed SHD				
Location:	Lands at 'St. Teresa's', Temple Hill, Monkstown, Blackrock, Co. Dublin					
Client:	Oval Target Limited					
Drawing Title:	Gate Lodge (G) - Proposed Elevations & Sections					
Drawing No.:	1706A-OMP-PS02-ZZ-DR-A-1101					